WRF CHEM in the marine environment

E.Miklos¹, D.Martin¹ and C.D.O'Dowd¹

¹School of Physics and Center for Climate and Air Pollution Studies, Ryan Institute for Environmental, Marine and Energy Research, National University of Ireland, Galway Keywords: WRF-CHEM, sea salt Presenting author email: e.miklos1@nuigalway.ie

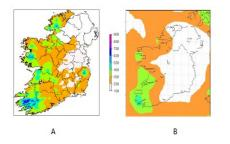
WRF-CHEM is the Weather Research and Forecasting (WRF) model coupled with Chemistry (Grell et al., 2005). The model simulates the emission, transport, mixing, and chemical transformation of trace gases and aerosols simultaneously with the meteorology. From a northern European perspective the contribution of sea salt to particular matter concentrations can be significant especially in coastal areas and the predictive ability of air quality models to forecast ambient sea salt levels is important for the effective management of air quality.

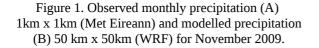
In this work we evaluate the performance of the WRF-CHEM model to forecast sea salt levels with particular emphasis on the Irish domain. Coarse and accumulation mode sea salt are determined using the parameterisation of Gong (2003) with fluxes calculated as a function of wind speed (based on the semi empirical paramaterisation of Monahan et al., 1986).

These fluxes are distributed in 4 size bins (1 sub-micron and 3 super micron). Simulations are performed for a winter and summer month in order to elucidate any seasonal bias in the parameterisation deployed.

For effective evaluation and validation a provisional assessment of the model performance with regard to meteorological indicators has been undertaken. These initial simulations have been centred over a European domain at a resolution of 50 x 50km and focus on November 2009.

Shown below in Figure 1 is the agreement between forecasts and observations for monthly averaged cumulative precipitation. Given the significant impact of wet deposition as a loss mechanism for ambient sea salt the ability to forecast accurately precipitation will have a significant bearing on the accuracy of the forecast.





Shown in Figure 2 is the agreement between modelled and measured wind direction over the same period from a measurement site in Iberian Peninsula (40.8000° N, 0.5167° E). There is also a high degree of correlation with wind speed (R>0.8).

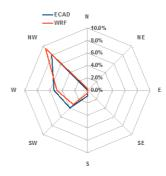


Figure 2. Observed monthly measured (ECAD) and modelled (WRF) wind direction for November 2009.

A more complete evaluation is currently being undertaken. Results for simulations will be evaluated against high resolution aerosol mass spectrometer speciated sub micron sea salt measurements as well as available speciated PM10 and PM2.5 filter measurements across a range of sites.

This work was supported by RH5250.

- Gong, S.L. (2003), A parametrization pf sea-salt aerosol source function for sub-and super-micron particles, Global Biogeochem Cy, 17 (4), 1097, doi:10.1029/2003gb002079
- Grell, G.A., Peckham, S.E., Schmitz, R., McKeen, S.A., Frost, G., Skamarock, W.C. and Eder, B. (2005) *Fully coupled online chemistry within the WRF model*, Atmos. Environ. **39**, 957-6976
- Monahan, E.C., Spiel, E.d., and Davidson, K.L. (1986) *A model of marine aerosol generation via whitecaps and wave disruption*, 167-174 pp., Reidel, Dordrecht